Poughkeepsie Rising Scenic Hudson's Work in Poughkeepsie

Duane Martinez River Cities Project Manager

Kate Phipps Education and Community Engagement Manager



Agenda

- Scenic Hudson history
- Roots and future of our presence in the City of Poughkeepsie
- Scenic Hudson initiatives
 - Fall Kill Creek
 - Dutchess County Urban Trail
 - City of Poughkeepsie Parks





Scenic Hudson

- 1963 Storm King Decision
- Land Conservation
- Advocacy
 - Hudson River PCBs
- Climate, Science and Stewardship
- Community Engagement
- River Cities







www.scenichudson.org/about -us/our -legacy



Historic work in Hudson Valley Cities


• Saw Mill River, Yonkers





Historic work in Hudson Valley Cities

• Saw Mill River, Yonkers





River Cities Program

Kingston - Newburgh - Poughkeepsie Start with the premise that an equitable, sustainable, healthy, and livable Hudson Valley must include cities that reflect the voices and visions of their residents .





Scenic Hudson





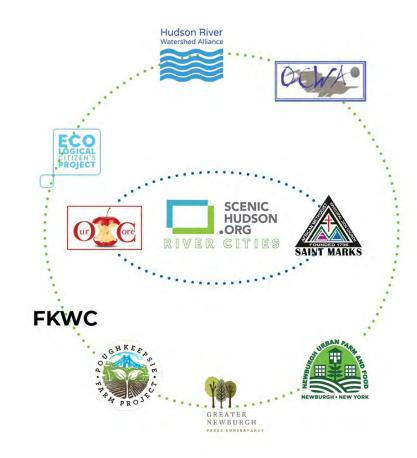
Scenic Hudson + Frontline and grassroots groups





Scenic Hudson + Frontline and grassroots groups + Community Organizations





Scenic Hudson + Frontline and grassroots groups + Community Organizations + Institutional partners





Scenic Hudson + Frontline and grassroots groups + Community Organizations + Institutional partners + Government agencies






Community Engagement

- Listening sessions in 2017
- Connections at community events
- Focus groups in 2021
- Participatory planning and design









Poughkeepsie is homebase

- 1 Civic Center Plaza
- 58 Parker Ave







Population density

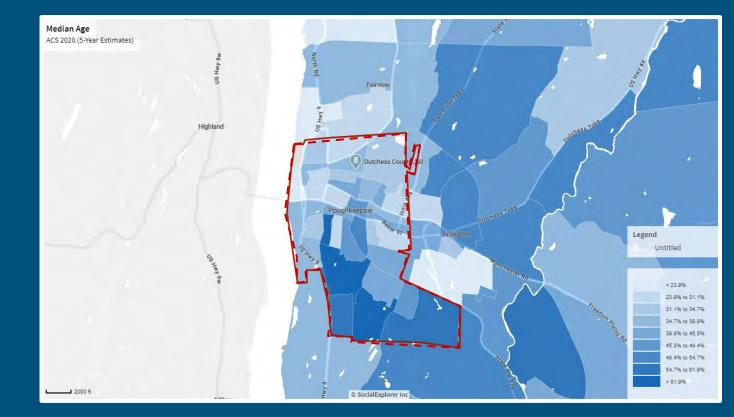
Darker = Denser





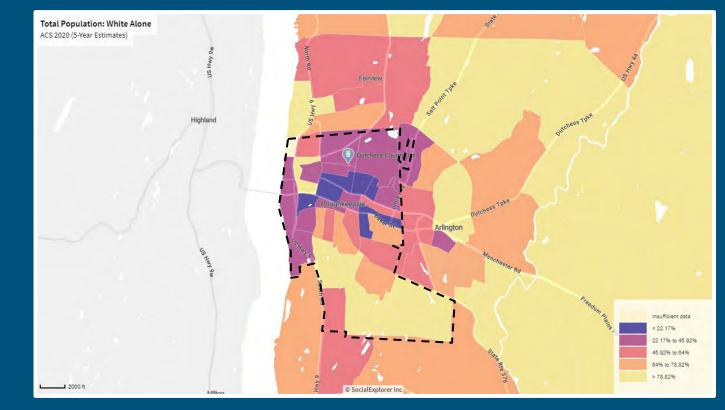
Median Age Darker = Older

SCENIC



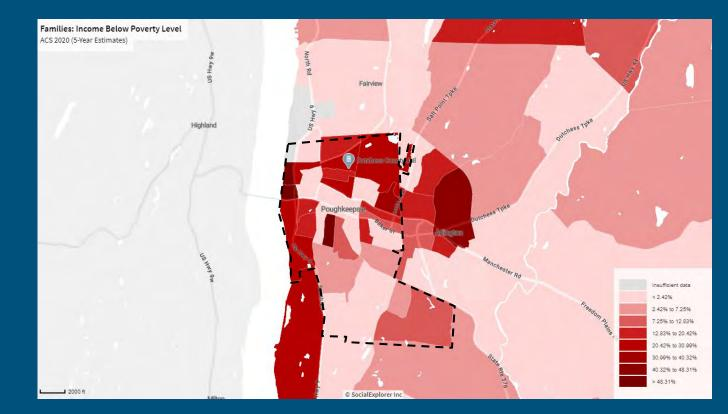
Race Darker = BIPOC

SCENIC



Family Poverty Darker = More Households

SCENIC



Walks to work Darker = Higher percentage

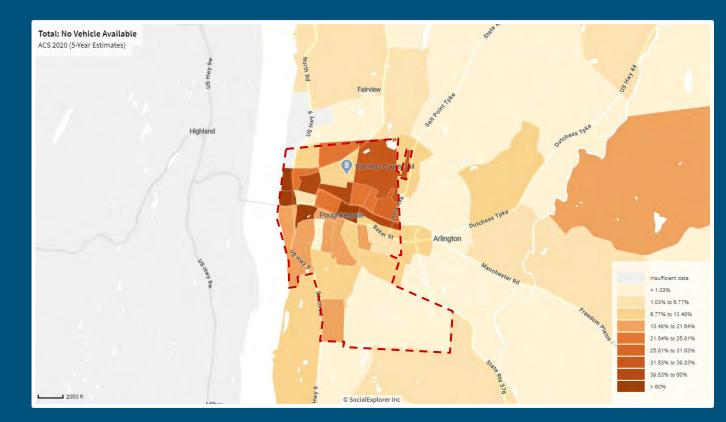
SCENIC



No household vehicle

Darker = Higher percentage





Climate and Environmental Justice

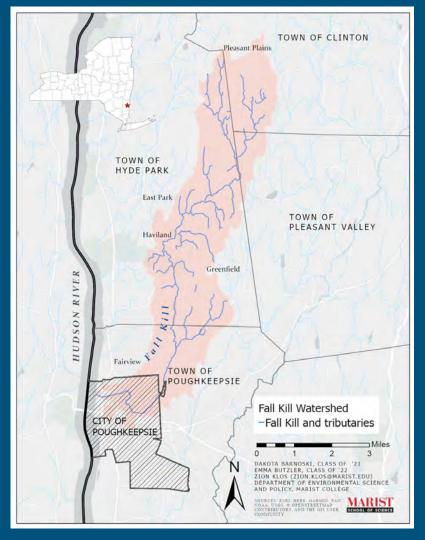
- Listening
- Data
- Education
- Technical Assistance
- Community Organizing
- Participatory Design
- Understanding
 Disproportionate Harm





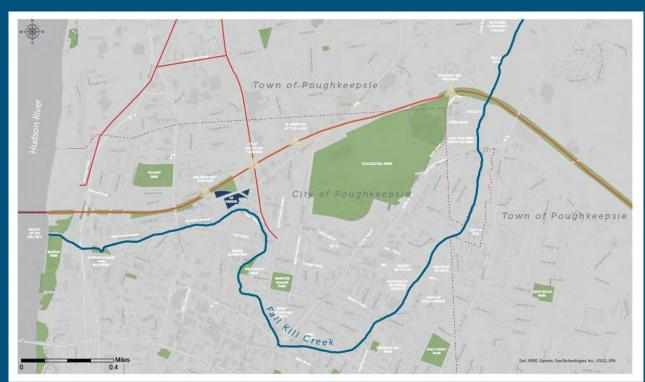
- 16 miles long
- Watershed covers 19.5 square miles (12,476 acres) of land






 Key natural asset that frames and organizes our work













SCENIC HUDSON •ORG





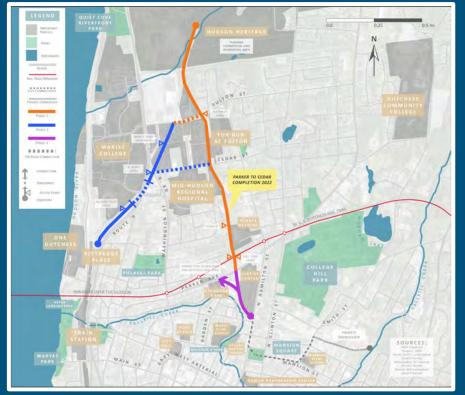






Dutchess Urban Trail

- Purchase of 2.7 miles of decommissioned CSX railbed
- Donated the land to Dutchess County
- Dutchess County developing a multiuse trail
 - Connecting POK train station, Marist
 College and N. Hamilton Street





www.dutchesscountyurbantrail.com

Fall Kill Strategy

- Long envisioned concept
- "Blueway"
- Activating "Moments" along the creek
- Connecting neighborhoods





Pershing Avenue Park and Urban Farm





Pershing Avenue Park and Urban Farm





Pershing Avenue Park and Urban Farm





Malcolm X Park







Malcolm X Park



Malcolm X Park





Questions?



Contact Information: Duane Martinez <u>dmartinez@scenichudson.org</u>

Kate Phipps kphipps@scenichudson.org

